

Area Overview



VANDERBILT UNIVERSITY WEDICAL CENTER





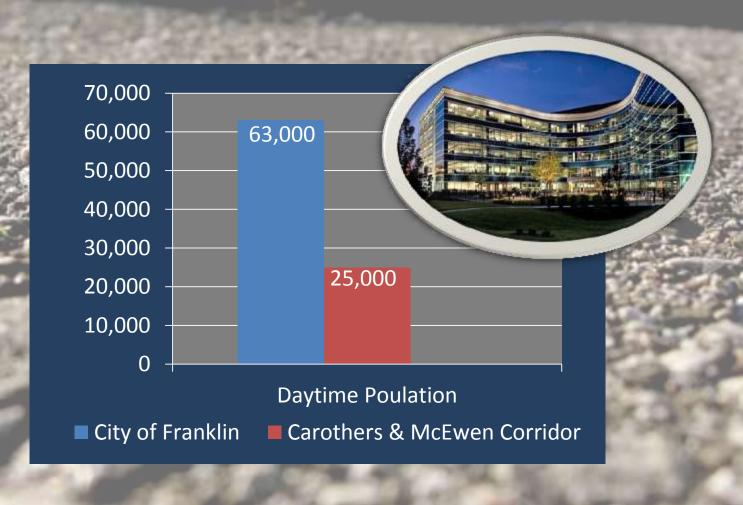




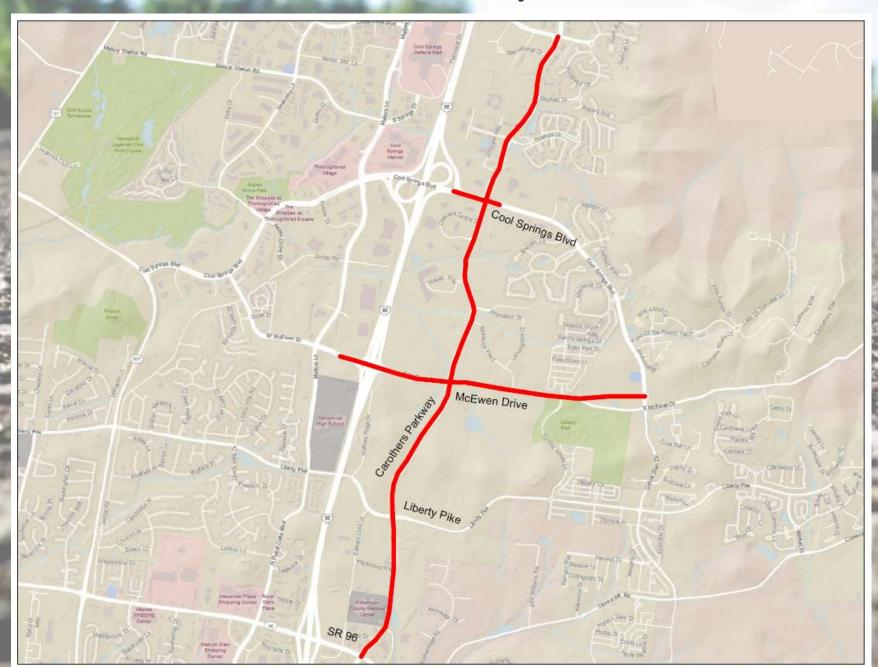
Daytime Population

An estimated 25,000 people will inhabit the Carothers & McEwen corridor during the day.

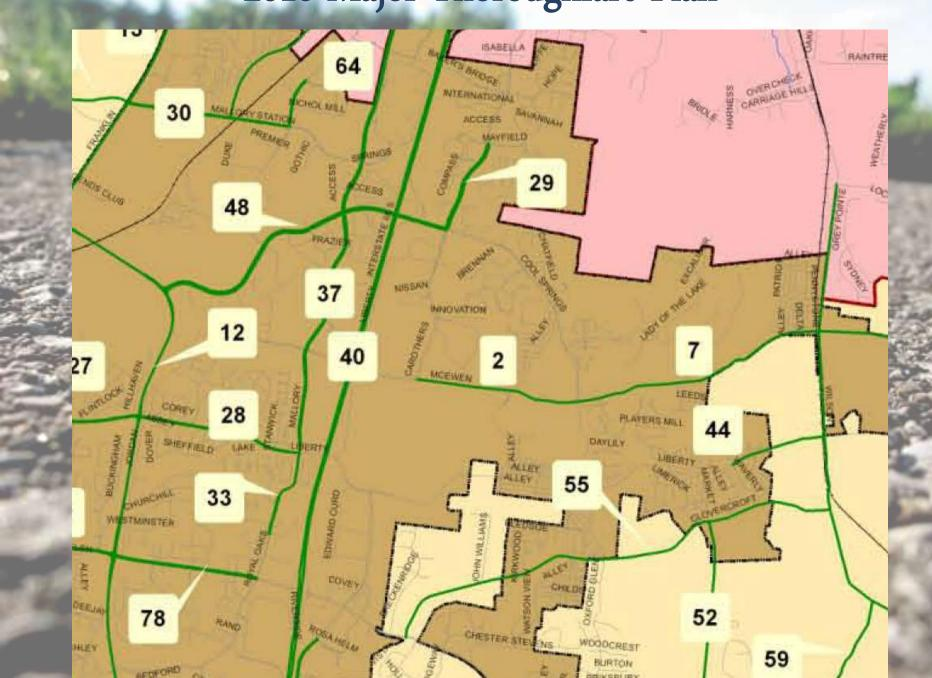
That's roughly 40% of the City of Franklin's population in 2010!



Overview of Study Area



2010 Major Thoroughfare Plan



Carothers - Existing Typical Section



Summary of Needed Improvements

- Widen Carothers Parkway from 4 to 6 lanes from Bakers Bridge to Highway 96
- Widen McEwen Drive from 4 to 6 lanes from Mallory Lane to Resource Parkway
- Multiple Sewer Line Upgrades in the Area
- Multiple Turn Lanes, Additional ROW, and Several Large Utility Relocations
- Construction of a Significant Intersection at McEwen and Carothers

How Much Will This Cost?

- Roadway Improvements
 - \$48 to 64 million (Preliminary Estimate for Roadway, ROW and Utility Relocation)
- Sanitary Sewer
 - \$1.2 to 2.6 million
- Projected Roadway Impact Fees
 - \$34.5 million



What Is the Next Step?

Immediate Needs:

- Endorse a Resolution Adopting a Specific Option from the Integrated Growth Plan
- Collaborate with Franklin Transit Authority to Perform a Regional Transit Feasibility Study for the Cool Springs Area

Long Term Needs:

- Establish Comprehensive Transportation Plan
- Implement Adaptive Signal Timing in Cool Springs Area
- Create a series of phased CIP projects



